

3950 - 3972 WHITE PLAINS RD, BRONX, NY 10466 Located b/w 224th & 225th Streets at MTA 225th St Stop (#2 & #5 Trains)

AVAILABLE +/- 33,910 SF Lot

Highly Trafficked, Vibrant Area with Fantastic Community Purchase Power

CONTACT OWNER'S

EXCLUSIVE AGENT

FOR SALE

- +/- 33,910 SF Lot
- +/- 258 Linear Feet of Frontage
- Currently, +/- 17,790 SF of Improved Retail (Tax) Payers

CALL FOR PRICING & DETAILS



JON GORDON: 914-779-8200 x115 jgordon@admiralrealestate.com



(Currently unavailable





PROPERTY DETAILS

LOCATION:

White Plains Road between E 224th and E 225th Streets

PUBLIC TRANSPORTATION:

Immediate access to #2 & 5 MTA subway trains and bus stop at 225th St

ZONING:

Multiple commercial options. (See Page 6 for details.)

NEARBY RETAILERS:

Foot Locker, ShopFair, Papa Johns, KFC, Subway, MoneyGram, Liquor, Pharmacy, Fish Market, Rainbow, Food Universe, Wonder Pets

HIGHWAY ACCESS:

Located between Bronxwood Ave and Bronx River Parkway

CONTACT OWNER'S

EXCLUSIVE AGENT:

TRAFFIC COUNT:

Over 10,000 vehicles per day



JON GORDON: <u>914-779-8200</u> x115 jgordon@admiralrealestate.com





NEW YORK MTA TRAIN ACCESS



Located in the Wakefield section of the Bronx, the subject site sits just steps from the MTA's #2 and 5 trains entrance/exit stairwell, drawing in thousands of commuters each day.

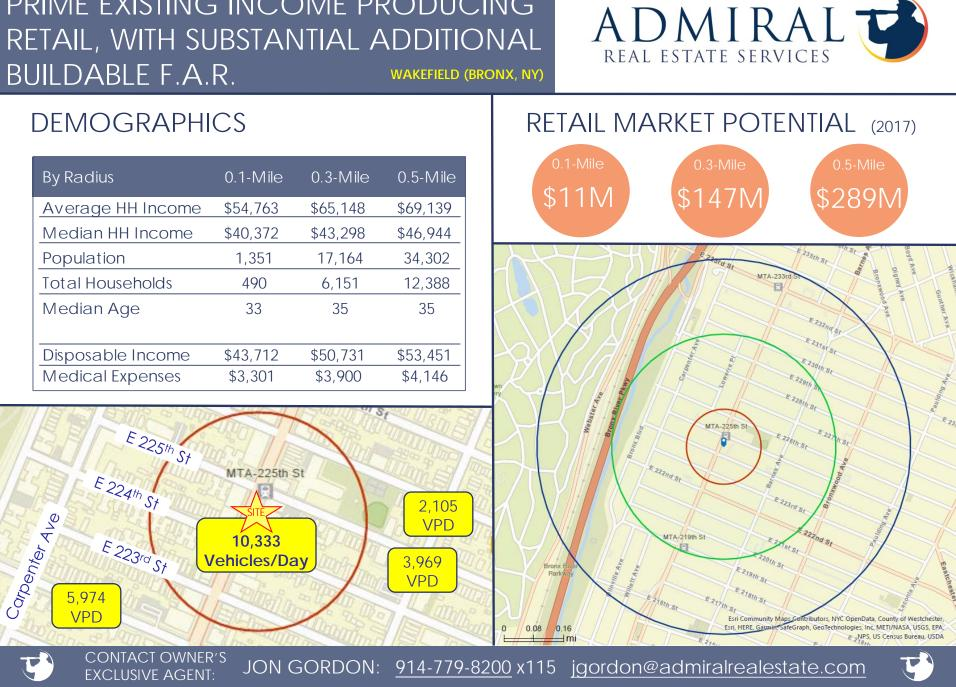
MTA #2 & 5 TRAIN <u>RIDERSHIP</u>

Weekday: Nearly 4,000

Weekend: Over 3,500

(2019 mta.info)

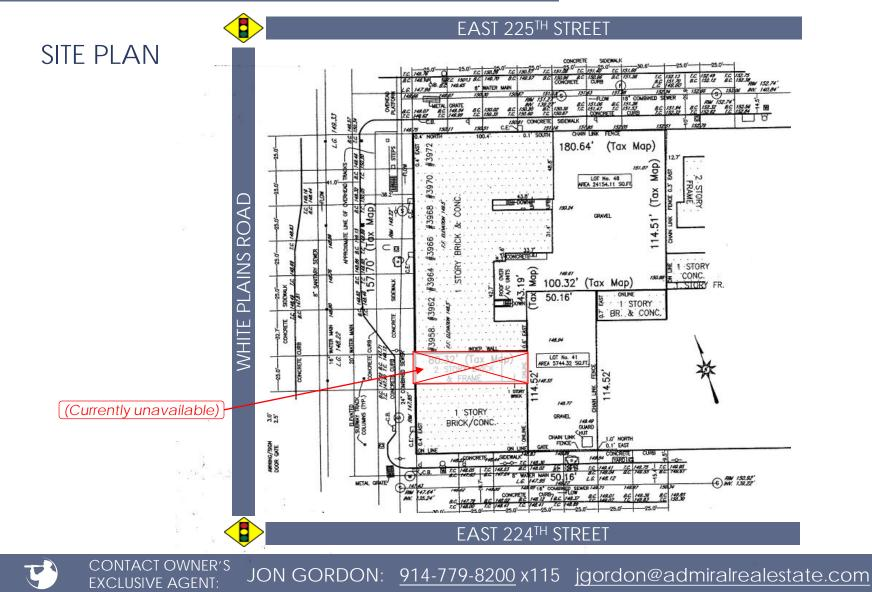




PRIME EXISTING INCOME PRODUCING

All information furnished regarding property for sale, rental or financing is from sources deemed reliable, but no representations or warranties, express or implied, are made as to the accuracy thereof.









ZONING & PLANNNG DETAILS

713 EAST 224 STREET, 10466

Bronx (Borough 2) | Block 4838 | Lot 41 Zoning District: R6 C1-4 Land Use: Parking Facilities Lot Area: +/-5,730 sq ft Lot Frontage: 50.08 ft Lot Depth: 114.42 ft Building Class: Unlicensed Parking Lot (G7)

3958 WHITE PLAINS ROAD, 10466

CONTACT OWNER'S

EXCLUSIVE AGENT:

Bronx (Borough 2) | Block 4838 | Lot 50 Zoning Districts: R6 R5 C1-4 Land Use: Commercial & Office Buildings Lot Area: +/-24,154 sq ft Lot Frontage: 157.7 ft Lot Depth: 180.64 ft Year Built: 1931 Building Class: Store Buildings (Taxpayers Included) – One Story Retail Building (K1) Number of Buildings: 1 Number of Floors: 1 Gross Floor Area: 13,790 sq ft Total # of Units: 12

3950 WHITE PLAINS ROAD, 10466

Bronx (Borough 2) | Block 4838 | Lot 44 Zoning District: R6 C1-4 Land Use: Commercial & Office Buildings Lot Area: +/-4,026 sq ft Lot Frontage: 50.17 ft Lot Depth: 80.25 ft Year Built: 1930 Building Class: Store Buildings (Taxpayers Included) – One Story Retail Building (K1) Number of Buildings: 1 Number of Floors: 1 Gross Floor Area: 4,000 sq ft Total # of Units: 3

+/- 17K SQ. FT. BUILT-OUT RETAIL WITH PROJECTED GROSS INCOME OF **\$726,000**

Source: NYC Planning ZoLa Map

Y

JON GORDON: 914-779-8200 x115 jgordon@admiralrealestate.com





SITE AERIAL & MTA TRANSIT




Bx39

Two (2) bus stops within steps of site:

- (1) Southeast corner of White Α. Plains Road & E 225th Street
- (1) Northwest corner of White Β. Plains Road & E 225th Street

EXCLUSIVE AGENT:





Subway

TA

CONTACT OWNER'S

JON GORDON: 914-779-8200 x115 jgordon@admiralrealestate.com



WHITE PLAINS RD

All information furnished regarding property for sale, rental or financing is from sources deemed reliable, but no representations or warranties, express or implied, are made as to the accuracy thereof.

VISIBLITY

EXCLUSIVE AGENT:



ADMIRAL VICES







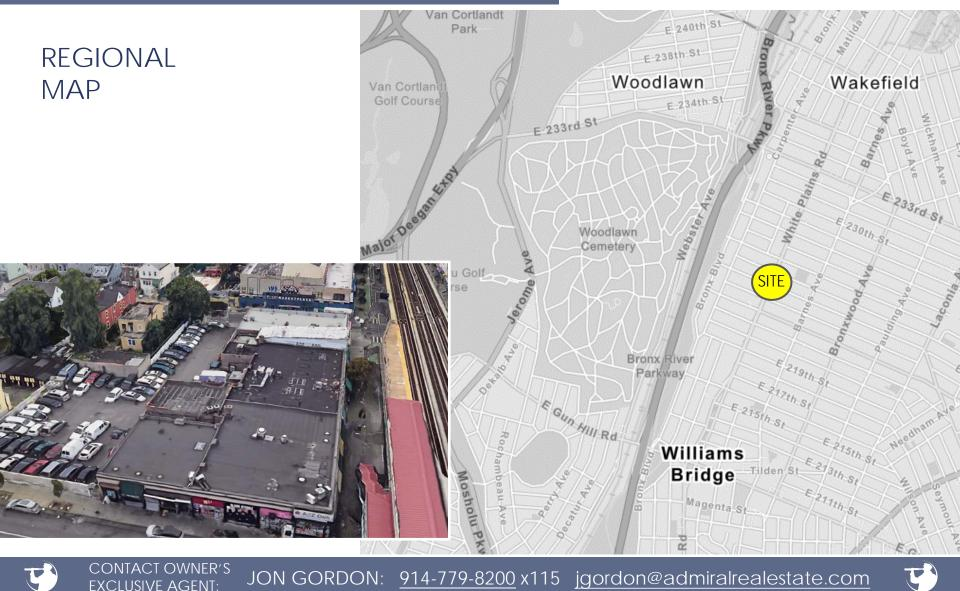
WAKEFIELD AERIAL

- Bronx River Parkway
- Webster Avenue
- White Plains Road
- Bronxwood Avenue









All information furnished regarding property for sale, rental or financing is from sources deemed reliable, but no representations or warranties, express or implied, are made as to the accuracy thereof.